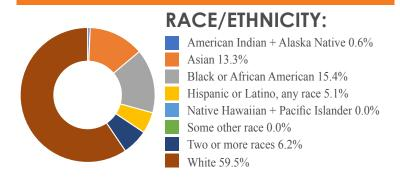
PEOPLE



LANGUAGES: For translation & interpretation

Total Languages
Spoken

DON can help identify recommended languages

WHAT WE'RE HEARING

Housing/Homelessness

- Homelessness, encampments
- · Affordable Housing
- Affordable housing developments- Mercy Housing, Mt. Baker Housing, Downtown Emergency Serivces
- Plans to build two private schools on Imperial Lanes parcel

Transportation

- Pedestrian crossing safety at MLK & Rainier intersection
- Need for improved bus service & reliability
- Connection needed between transit station & light rail station
- Speeding
- Parking

Public Safety

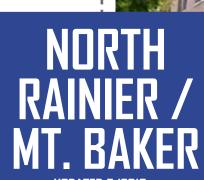
- · Illegal dumping
- Public safety around light rail station

Small Business/Economic Development

• Desire for economic development around the light rail station

Other

· Local area flooding



UPDATED 5/2018



North Rainier / Mt. Baker Citywide

32.1	53
20.2	15
12.6	11
40.5	33
23.4	22
90.8	93
61	57
94,840	65, 277
7.5	7
14.1	14
	20.2 12.6 40.5 23.4 90.8 61 94,840 7.5

LEARN MORE

Local Blogs + News

- kvru.org
- southseattleemerald.com
- nwfacts.com
- seattlemedium.com
- Ethnic Media: seattle.gov/iandraffairs/EMP

Didn't capture it?

Contact the Department of Neighborhoods at NeighborhoodSnapshot@seattle.gov or call 206.615.0856

More Resources

Source: 2009-2013 American Community Survey

For a document with live web links, visit http://www.seattle.gov/neighborhoods/neighborhoods/neighborhoods-and-districts



SPACES TO GATHER

- 2100 Building
- Artspace Hiawatha Lofts
- Asian Counseling and Referrals Services
- Franklin High School
- · Kings Hall
- Mount Baker Community Club
- Mount Baker Housing Community
 Room
- Northwest African American Museum

NEIGHBORHOOD/COMMUNITY GROUPS

Neighborhood / Community Based Organizations

- 2100 Building Non-Profit Organizations
- Asian Counseling and Referral Service
- · Center Park Resident Council
- Friends of Mount Baker Town Center
- <u>Lighthouse for the Blind Action Team</u>
- Mount Baker Community Club
- Mt. Baker Housing Association
- · Northwest African American Museum
- Wellspring Family Services

Business

- Ethnic Business Coalition
- Mount Baker Hub Business Association
- Rainier Chamber of Commerce

Transportation / Environment

• Rainier Valley Greenways

Public Safety

- South Seattle Crime Prevention Council
- Emergency Hubs & Block Watches

PLANS / REPORTS / RESOURCES

Current Plans / Reports / Resources

· Accessible Mt Baker

Neighborhood Past Plans / Reports / Resources

- Mount Baker Town Center Neighborhood Design Guidelines
- North Rainier Planning

Citywide Past Plans / Reports / Resources

- · Growth and Livability
- · Legacy Business Study
- · Commercial Affordability
- The Creation, Activation & Preservation of Cultural Space Report
- 2017 Parks and Open Space Plan
- Parks Community Center Strategic Plan
- Pedestrian Master Plan
- · Freight Master Plan
- Bike Master Plan
- Transit Master Plan
- Housing Affordability & Livability Agenda
- Seattle's Comprehensive Plan
- Outside Citywide
- Encouraging Backyard Cottages

Current Outreach Efforts

PLANNING PROJECTS ASKING FOR INPUT

Housing/Homelessness/Land Use

- Housing Affordability & Livability Agenda
- Comprehensive Plan Amendments
- Accessory Dwelling Units EIS

Transportation/Roads

- Accessible Mount Baker
- Rainier Avenue South Corridor Project

Parks/Open Space

• Cheasty Mountain Bike/Pedestrian Trail Pilot Project

GET IN TOUCH

Department of Neighborhoods

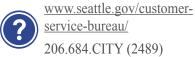
Office: 206.615.0856 NeighborhoodSnapshot@seattle.gov www.seattle.gov/neighborhoods



Mayor's Office

206.684.4000 www.seattle.gov/mayor

Customer Service Bureau



Council Member Bruce Harrell, District 2

<u>bruce.harrell@seattle.gov</u>// 206.684.8804 <u>seattle.gov/council/harrell</u>

Council Member Kshama Sawant, District 3

kshama.sawant@seattle.gov 206.684.8016 seattle.gov/council/sawant